

MARTIN COLLING 🥥


0



# WITH IT?

- **GIS** > MAPS >>APPS
- REPORTS > DISSECTED / INTERPRETED
- PUBLICITY





## HOW DO WE SHARE DATA

- STAKEHOLDERS: FARMERS, EA, NW, CA, DU, GENERAL PUBLIC, LOCAL PARTNERSHIPS, RIVERS TRUST, EUROPEAN PROJECT PARTNERS (DATA SHARING ACT PERMITTING)
- WHY: PROJECT NEEDS, UPDATING PARTNERS & PUBLIC (VOLUNTEERING AND WORK).

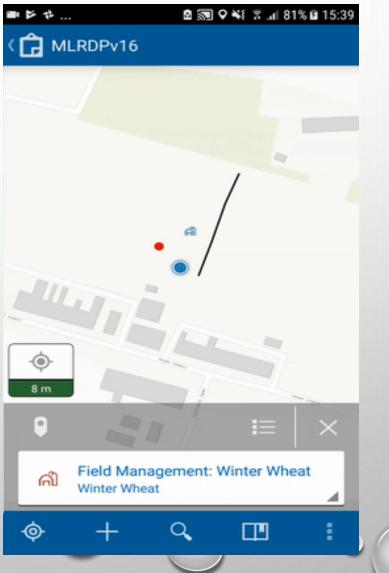




# **CURRENT DEVELOPMENTS: FARMING APP**

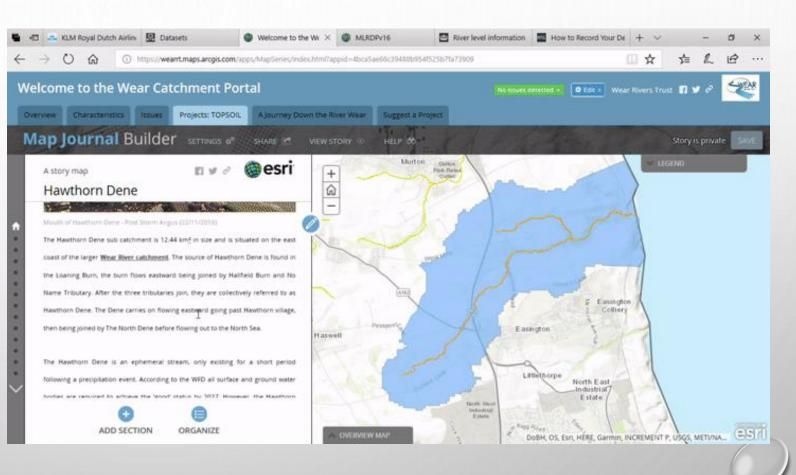
- WHAT ARE THE ESRI: COLLECTOR/EXPLORER APPS?
- WHY WAS THE APP DEVELOPED?
- AUDIENCE?
- WHAT IT CURRENTLY DOES
- WHAT DO WE WANT IT TO DO
- LONG TERM APPLICATIONS





# **CURRENT DEVELOPMENTS: STORYMAPS**

- WHAT IS A STORYMAP?
- WHY WAS IT DEVELOPED?
- AUDIENCE?
- WHAT IT CURRENTLY DOES
- WHAT DO WE WANT IT TO DO
- LONG TERM APPLICATIONS





### **LIMITATIONS AND FUTURE REQUIREMENTS**

#### **MAIN ISSUES / BARRIERS**

- DATA.GOV CAN BE A MAZE
- DATA REQUEST TIME SCALES (20 DAYS)
- REQUESTS PASSED BETWEEN DEPT'S
- NOT ALL DATA IS AVAILABLE
- SHARING ISSUES
- UPDATES SLOW TO MATERIALISE
- UPDATED DATA PACKAGES NOT PROACTIVELY SENT OUT

#### **NEEDS**

- SPEEDY / STREAMLINED PROCESS
- DATA SHARE PROCESS LONGWINDED (E.G. PLC'S)
- CLEARLY DEFINED AVAILABILITY
- EASILY ACCESSIBLE DATABASE
- EMAIL ALERT SYSTEM (FOR DATA UPDATES)



#### WHAT DO OUR USERS REQUIRE?

- FARMERS: QUICK AND EASY TO DIGEST DATA, RELEVANT TO THEIR NEEDS.
- GENERAL PUBLIC: VISUALLY STRIKING, INFORMATIVE, ENTERTAINING DATA THAT IS EASILY EXPLAINED (PRE- ANALYSED DATA SETS SIMILAR TO CABA)
- PARTNERS: REDUCED RED TAPE FOR COMMERCIAL LICENSES (MAINLY AN ISSUE FOR THE COMMERCIAL COMPANY'S LEGAL TEAM)

